



JANUARY 2023







PROJECT PURPOSE

Project Focus

- To envision the next 30 years of Community Park • Focus on your use today
- How will your children and grandchildren use the park for the next 30 years

Purpose of today's meeting and survey

- To review three concepts that have been developed based on initial community feedback • Near 300 respondents from the first survey, including teachers, parents, neighbors, community members and
- user groups.
- We do not need to "pick one" concept; please provide feedback about components of each that you prefer.

Other Reminders

- Budget estimates will be available with the final concept in March.
- Community Park is a publicly funded park; access cannot be restricted.
- Design elements (restroom details, materials, colors, etc.) are part of a future process.
- Spread the word to your neighbors about the second feedback component!



COMMUNITY MEETING #1 NEEDS AND OPPORTUNITIES

DECEMBER | KICK-OFF PROJECT

• Gain feedback and ideas from community members



(TODAY) COMMUNITY MEETING #2 CONCEPTUAL DEVELOPMENT

WE ARE HERE!

JANUARY | CONCEPT DEVELOPMENT

- Compile all community feedback and ideas
- Create conceptual design options to explore the opportunities for the park masterplan

TODAY'S MEETING AGENDA

- Open house
- Goals and objectives
- Community feedback recap
- Conceptual approach
- Conceptual review
- •Open house



COMMUNITY MEETING #3 PARK MASTERPLAN

MARCH | MASTERPLAN REFINEMENT

• Synthesize conceptual plans into one masterplan solution.



ISSUES AND CONSIDERATIONS

Safety

- Existing activities and program organization have potential to cause safety concerns for park users.
- Sports play adjacent to other park users.
- Proximity to vehicular traffic and parking.

Facilities

- Existing facilities require improvements.
- Uneven ground creates accessibility issues.
- Natural conditions create an unusable playing surface.
- Inadequate storage for user groups.
- Overall accessibility.

Non-Negotiables

- Veterans Monument will not be moving or changing
- Prairie meadows will not become active play
- A dog park will not be discussed as an option.



GOALS AND OBJECTIVES

Improve Safety

- throughout the park.

Update Facilities

Increase Activity

• Organize program and activities to ensure safety

• Provide universal access throughout the park.

• Space sports activities safely in relation to park users.

• Upgrade existing facilities to meet the needs of the community and additional events.

Address uneven field conditions.

• Update irrigation system.

Provide new sport field facilities.

• Provide additional quality of life facilities (Restrooms) Include storage facilities for sports groups.

 Provide new opportunities that will support the current and future community for the next 30 years.

Social and event opportunities

Formal and natural play spaces

• Educational and natural experiences

Increased seating and gathering spaces.







SCAN TO VIEW RESULTS



KEN CARYL COMMUNITY PARK BrightView

SURVEY RESULTS: WHAT DO YOU WANT IN YOUR PARK?



COMMUNITY PARK CAMPUS

Seating

- •8 Benches

Program

- - 3 Large Fields
 - •6 Small Fields
- 2 Baseball Fields
- Picnic Shelter
- Playground
- Portable Restrooms
- •2 Parking Lots

What we heard you like:

- Trails
- Walkability
- Open Fields
- Native Landscape

What we heard you would like to see:

- Field Improvements
- Safety lighting
- Additional seating
- Additional shade
- Additional structures


•7 Picnic Tables including 5 at Playground

• Native Walk and Garden in Prairie Meadows •1.1 miles of native trails and walks • Large Turf Space (Multi-Purpose Fields)

• Memorials (Benches and Veterans Monument)

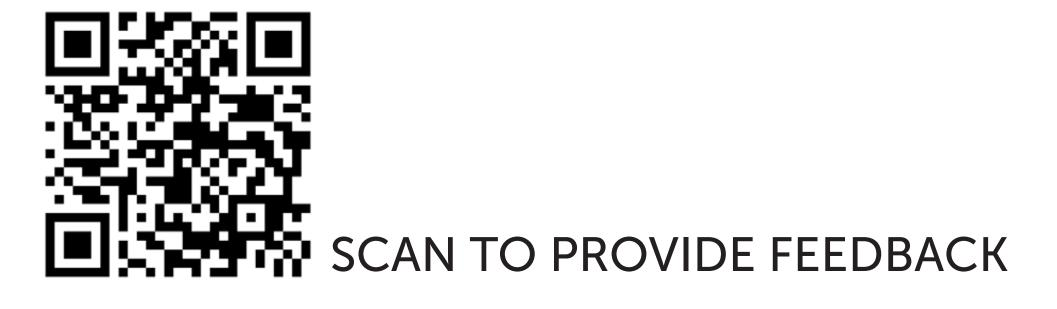
KEN CARYL COMMUNITY PARK

BrightView



CONCEPT 1: THE HUB

Preserving as much field as possible, most updates are focused on the south, creating a hub of pavilions centrally located between baseball and multi-purpose fields.





CONCEPT 2: THE PROMENADE

Focused on the pedestrian experience, a shaded allee guides the park-goer along all existing and added amenities, including a new festival plaza, event pavilion and additional playground/shelter.



CONCEPT 3: THE DRY CREEK

Bringing forward the native experience, a dry creek runs from a new northern parking lot down south. A new series of playground and pavilion pods is scattered along the creek landing at a large plaza for events and water play.











CONCEPT 1: THE HUB

Pros:

- Maximize soccer fields
- Shared pavilion use
- Use existing pavilion
- Large event pavilion

Cons:

- Pavilions far from parking
- Constricted baseball access
- Teeball with multi purpose fields



SCAN TO PROVIDE FEEDBACK



CONCEPT 2: THE PROMENADE

Pros:

- Food truck access
- Contained playground
- Pavilion/bathroom close to parking
- Large event pavilion
- Sloped spectator lawn near fields

Cons:

• Reduced multipurpose field

- Sloped spectator lawn



CONCEPT 3: THE DRY CREEK

Pros:

- Several pavilions
- Pavilion/bathroom close
- to parking
- near fields
- Event plaza

KEN CARYL COMMUNITY PARK

Cons:

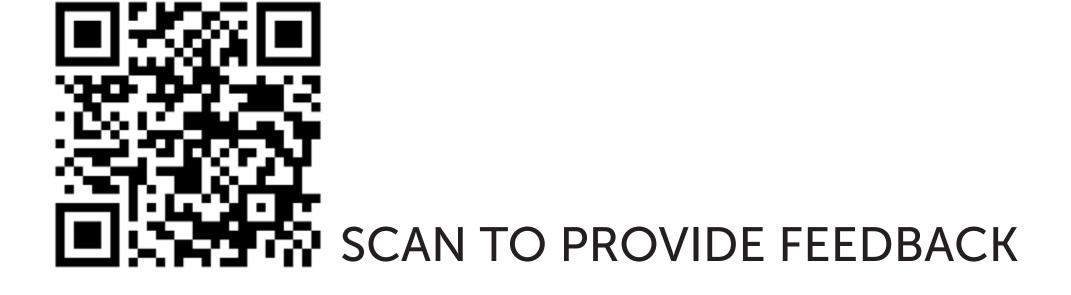
• Reduced multipurpose field

BrightView



CONCEPT 1: THE HUB

Preserving and revitalizing the native landscape of Prairie Meadows while adding some additional shade and seating to enhance the user experience.

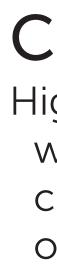




CONCEPT 2: THE PROMENADE

Introducing seating pods to Prairie Meadows, also functioning as outdoor learning spaces for school activities and lessons.

This concept adds a bike course to the south side of Waverly Mountain Road along with additional parking.





CONCEPT 3: THE DRY CREEK

Highlighting the native landscape of Prairie Meadows with additional plantings and shade. 6 pickleball courts with dedicated parking line the southern end of Waverly Mountain Road.

KEN CARYL COMMUNITY PARK BrightView



POLLINATOR WALK




OUTDOOR LEARNING



TRATION AND NATIVE GARDEN DEMO



DRY CREEK



ALLEE OF TREES



NATIVE GARDEN WALK



PARK SEATING



NATURE EDUCATION



WATER PLAY



NATURE PLAY



SLOPE PLAY



WORKOUT COURSE



MISTING POLES



CLIMBER PLAY



TRADITIONAL PLAY



BIKE SKILLS COURSE







PICKLEBALL



FESTIVAL PLAZA

KEN CARYL COMMUNITY PARK BrightView 5

CONCEPT IMAGERY

CORNHOLE/BAG TOSS

BATTING CAGES



MUSIC / SPECIAL EVENTS



PICNIC PAVILION



FOOD TRUCKS









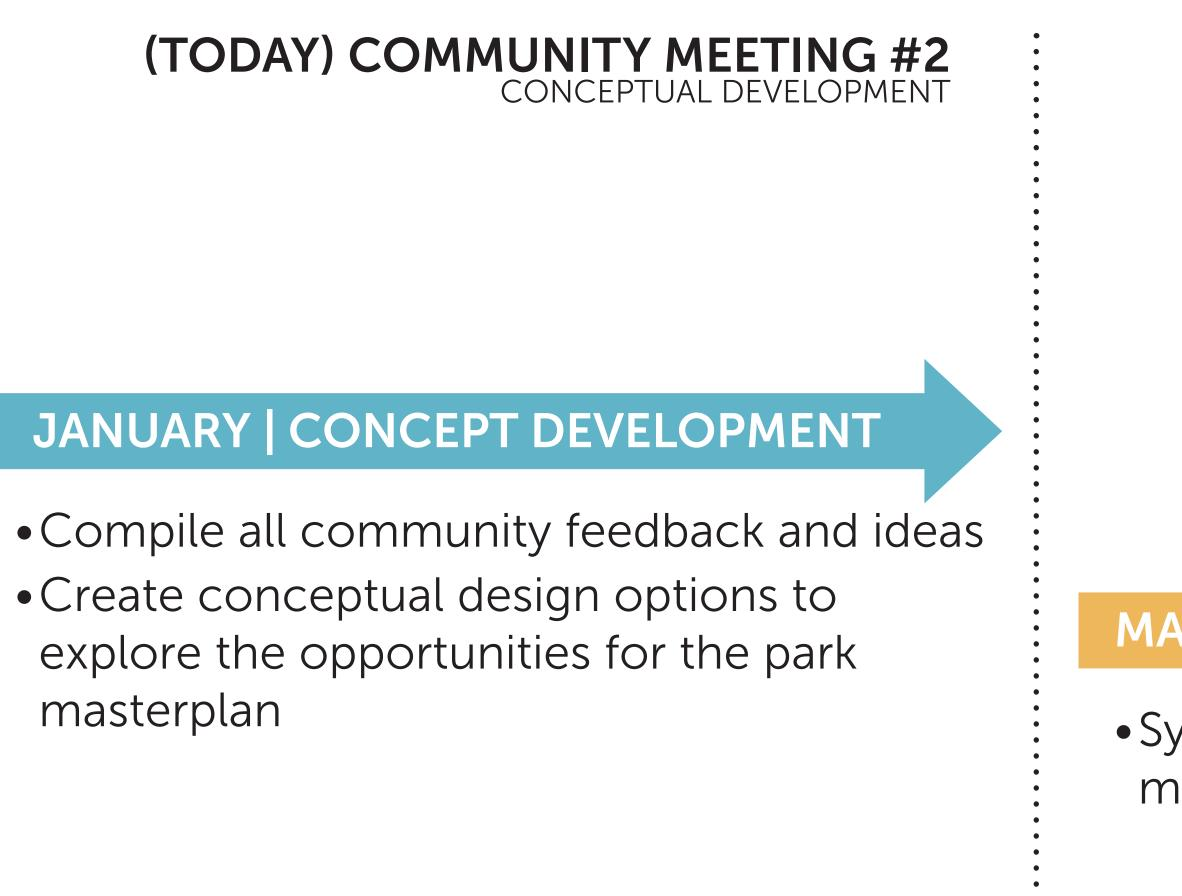
COMMUNITY MEETING #1 NEEDS AND OPPORTUNITIES

DECEMBER | KICK-OFF PROJECT

 Gain feedback and ideas from community members







WHAT CAN YOU DO TO STAY INVOLVED?

- Reach out to District Manager, Traci Wieland, at traciw@kcranch.org with any questions, ideas, concerns, etc.
- Engage in the community survey questions on MentiMeter using the QR Code.
- Follow any updates via the following mediums
 - Website (ken-carylranch.org)
 - Facebook
 - Weekly E-news
 - Newspaper



COMMUNITY MEETING #3 PARK MASTERPLAN

MARCH | MASTERPLAN REFINEMENT

• Synthesize conceptual plans into one masterplan solution.

